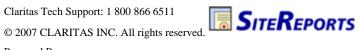
Radius:12610 WORLD PLAZA LN, FORT MYERS, FL 33907-3987, aggregate Radius:12610 WORLD PLAZA LN, FORT MYERS, FL 33907-3987, aggregate Radius:12610 WORLD PLAZA LN, FORT MYERS, FL 33907-3987, aggregate

Description	0.00 - 1.00 n <i>Radius</i>		0.00 - 5.00 m <i>Radius</i>	niles %	0.00 - 10.00 r Radius	
Population	Ruttus	70	Ruutus	70	Ruutus	70
2012 Projection	15,794		158,278		469,943	
2007 Estimate	14,624		136,523		401,449	
2000 Census	13,317		106,872		306,381	
1990 Census	11,887		87,612		244,276	
Growth 2007-2012	8.00%		15.94%		17.06%	
Growth 2000-2007	9.81%		27.74%		31.03%	
Growth 1990-2000	12.03%		21.98%		25.42%	
2007 Est. Population by Single Race Classification	14,624		136,523		401,449	
White Alone	11,885	81.27	116,061	85.01	334,059	83.21
Black or African American Alone	1,135	7.76	10,687	7.83	34,551	8.61
American Indian and Alaska Native Alone	50	0.34	348	0.25	1,435	0.36
Asian Alone	169	1.16	2,231	1.63	4,958	1.24
Native Hawaiian and Other Pacific Islander Alone	7	0.05	89	0.07	399	0.10
Some Other Race Alone	985	6.74	4,255	3.12	17,481	4.35
Two or More Races	392	2.68	2,852	2.09	8,566	2.13
2007 Est. Population Hispanic or Latino by Origin*	14,624		136,523		401,449	
Not Hispanic or Latino	11,088	75.82	119,754	87.72	343,051	85.45
Hispanic or Latino:	3,536	24.18	16,769	12.28	58,398	14.55
Mexican	1,687	47.71	4,907	29.26	16,300	27.91
Puerto Rican	817	23.11	5,096	30.39	18,172	31.12
Cuban	168	4.75	1,521	9.07	5,442	9.32
All Other Hispanic or Latino	864	24.43	5,244	31.27	18,484	31.65
2007 Est. Hispanic or Latino by Single Race Class.	3,536		16,769		58,398	
White Alone	2,328	65.84	10,879	64.88	35,381	60.59
Black or African American Alone	70	1.98	555	3.31	1,743	2.98
American Indian and Alaska Native Alone	20	0.57	122	0.73	425	0.73
Asian Alone	2	0.06	44	0.26	97	0.17
Native Hawaiian and Other Pacific Islander Alone	0	0.00	21	0.13	105	0.18
Some Other Race Alone	952	26.92	4,063	24.23	16,964	29.05
Two or More Races	164	4.64	1,085	6.47	3,684	6.31



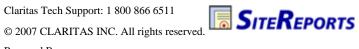
Prepared On: Tues Jul 17, 2007 Page Of 12



Radius:12610 WORLD PLAZA LN, FORT MYERS, FL 33907-3987, aggregate Radius:12610 WORLD PLAZA LN, FORT MYERS, FL 33907-3987, aggregate Radius:12610 WORLD PLAZA LN, FORT MYERS, FL 33907-3987, aggregate

Description	0.00 - 1.00 m <i>Radius</i>	niles %	0.00 - 5.00 m Radius	iles %	0.00 - 10.00 n Radius	niles %
2007 Est. Pop. Asian Alone Race by Category*	169		2,231		4,958	
Chinese, except Taiwanese	26	15.38	381	17.08	778	15.69
Filipino	28	16.57	445	19.95	1,268	25.57
Japanese	7	4.14	83	3.72	216	4.36
Asian Indian	50	29.59	720	32.27	1,143	23.05
Korean	13	7.69	188	8.43	512	10.33
Vietnamese	18	10.65	134	6.01	370	7.46
Cambodian	0	0.00	0	0.00	6	0.12
Hmong	0	0.00	0	0.00	4	0.08
Laotian	0	0.00	11	0.49	104	2.10
Thai	2	1.18	29	1.30	111	2.24
Other Asian	24	14.20	187	8.38	336	6.78
Two or more Asian categories	1	0.59	53	2.38	110	2.22
2007 Est. Population by Ancestry	14,624		136,523		401,449	
Pop, Arab	28	0.19	559	0.41	1,043	0.26
Pop, Czech	54	0.37	718	0.53	1,931	0.48
Pop, Danish	47	0.32	354	0.26	1,139	0.28
Pop, Dutch	168	1.15	1,529	1.12	4,368	1.09
Pop, English	1,488	10.18	13,764	10.08	35,189	8.77
Pop, French (except Basque)	331	2.26	3,094	2.27	8,702	2.17
Pop, French Canadian	71	0.49	1,248	0.91	3,900	0.97
Pop, German	1,761	12.04	18,311	13.41	53,775	13.40
Pop, Greek	52	0.36	894	0.65	1,986	0.49
Pop, Hungarian	84	0.57	814	0.60	2,394	0.60
Pop, Irish	1,456	9.96	12,859	9.42	36,747	9.15
Pop, Italian	993	6.79	10,363	7.59	31,497	7.85
Pop, Lithuanian	36	0.25	525	0.38	1,049	0.26
Pop, United States or American	1,085	7.42	9,757	7.15	30,285	7.54
Pop, Norwegian	109	0.75	1,385	1.01	3,703	0.92
Pop, Polish	335	2.29	3,942	2.89	11,057	2.75
Pop, Portuguese	34	0.23	503	0.37	1,391	0.35
Pop, Russian	111	0.76	1,062	0.78	2,448	0.61
Pop, Scottish	251	1.72	2,268	1.66	5,739	1.43
Pop, Scotch-Irish	170	1.16	1,850	1.36	4,870	1.21
Pop, Slovak	27	0.18	402	0.29	1,128	0.28
Pop, Subsaharan African	54	0.37	206	0.15	796	0.20
Pop, Swedish	175	1.20	1,501	1.10	3,869	0.96
Pop, Swiss	22	0.15	390	0.29	860	0.21
Pop, Ukrainian	47	0.32	351	0.26	1,000	0.25
Pop, Welsh	78	0.53	600	0.44	1,727	0.43
Pop, West Indian (exc Hisp groups)	355	2.43	2,895	2.12	4,547	1.13

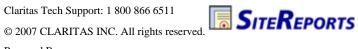
Prepared On: Tues Jul 17, 2007 Page 2 Of 12



Radius:12610 WORLD PLAZA LN, FORT MYERS, FL 33907-3987, aggregate Radius:12610 WORLD PLAZA LN, FORT MYERS, FL 33907-3987, aggregate Radius:12610 WORLD PLAZA LN, FORT MYERS, FL 33907-3987, aggregate

Description	0.00 - 1.00 m <i>Radius</i>	niles %	0.00 - 5.00 miles <i>Radius</i> %		0.00 - 10.00 miles <i>Radius</i> %		
7 Est. Population by Ancestry							
Pop, Other ancestries	3,062	20.94	21,538	15.78	73,060	18.2	
Pop, Ancestry Unclassified	2,137	14.61	22,841	16.73	71,249	17.7	
7 Est. Pop Age 5+ by Language Spoken At Home	13,818		129,660		377,767		
Speak Only English at Home	11,272	81.57	111,615	86.08	325,954	86.2	
Speak Asian/Pacific Islander Language at Home	64	0.46	725	0.56	2,407	0.6	
Speak IndoEuropean Language at Home	754	5.46	7,490	5.78	17,086	4.5	
Speak Spanish at Home	1,705	12.34	9,293	7.17	31,099	8.2	
Speak Other Language at Home	23	0.17	537	0.41	1,221	0.3	
7 Est. Population by Sex	14,624		136,523		401,449		
Male	7,181	49.10	66,414	48.65	197,192	49.1	
Female	7,443	50.90	70,109	51.35	204,257	50.8	
Male/Female Ratio	0.96		0.95		0.97		
7 Est. Population by Age	14,624		136,523		401,449		
Age 0 - 4	807	5.52	6,863	5.03	23,682	5.9	
Age 5 - 9	791	5.41	6,808	4.99	23,129	5.7	
Age 10 - 14	696	4.76	6,764	4.95	23,572	5.8	
Age 15 - 17	319	2.18	4,022	2.95	14,598	3.6	
Age 18 - 20	422	2.89	3,775	2.77	13,111	3.2	
Age 21 - 24	674	4.61	5,599	4.10	17,819	4.4	
Age 25 - 34	2,530	17.30	17,263	12.64	49,454	12.3	
Age 35 - 44	1,918	13.12	16,789	12.30	52,295	13.0	
Age 45 - 49	838	5.73	9,014	6.60	27,793	6.9	
Age 50 - 54	690	4.72	8,751	6.41	25,499	6.3	
Age 55 - 59	573	3.92	8,486	6.22	23,000	5.7	
Age 60 - 64	497	3.40	8,129	5.95	21,983	5.4	
Age 65 - 74	1,347	9.21	15,560	11.40	40,563	10.1	
Age 75 - 84	1,674	11.45	13,391	9.81	32,741	8.1	
Age 85 and over	849	5.81	5,308	3.89	12,210	3.0	
Age 16 and over	12,240	83.70	114,708	84.02	326,079	81.2	
Age 18 and over	12,012	82.14	112,065	82.09	316,469	78.8	
Age 21 and over	11,590	79.25	108,290	79.32	303,358	75.5	
Age 65 and over	3,870	26.46	34,260	25.09	85,514	21.3	
7 Est. Median Age	40.60		45.21		41.76		
7 Est. Average Age	43.91		44.87		42.12		

Prepared On: Tues Jul 17, 2007 Page 3 Of 12



Radius:12610 WORLD PLAZA LN, FORT MYERS, FL 33907-3987, aggregate Radius:12610 WORLD PLAZA LN, FORT MYERS, FL 33907-3987, aggregate Radius:12610 WORLD PLAZA LN, FORT MYERS, FL 33907-3987, aggregate

Description		0.00 - 1.00 miles <i>Radius</i> %		0.00 - 5.00 miles <i>Radius</i> %		niles %
2007 Est. Male Population by Age	7,181		66,414		197,192	
Age 0 - 4	410	5.71	3,511	5.29	12,108	6.14
Age 5 - 9	426	5.93	3,523	5.30	11,869	6.02
Age 10 - 14	372	5.18	3,452	5.20	12,134	6.15
Age 15 - 17	161	2.24	2,088	3.14	7,489	3.80
Age 18 - 20	213	2.97	1,859	2.80	6,654	3.37
Age 21 - 24	373	5.19	2,956	4.45	9,389	4.76
Age 25 - 34	1,408	19.61	8,993	13.54	25,531	12.95
Age 35 - 44	1,072	14.93	8,639	13.01	26,387	13.38
Age 45 - 49	438	6.10	4,454	6.71	13,691	6.94
Age 50 - 54	337	4.69	4,168	6.28	12,443	6.31
Age 55 - 59	267	3.72	4,008	6.03	11,022	5.59
Age 60 - 64	228	3.18	3,760	5.66	10,201	5.17
Age 65 - 74	549	7.65	7,185	10.82	19,022	9.65
Age 75 - 84	644	8.97	5,818	8.76	14,553	7.38
Age 85 and over	285	3.97	1,999	3.01	4,697	2.38
2007 Est. Median Age, Male	37.13		42.90		40.09	
2007 Est. Average Age, Male	40.75		43.27		40.81	
2007 Est. Female Population by Age	7,443		70,109		204,257	
Age 0 - 4	396	5.32	3,352	4.78	11,574	5.67
Age 5 - 9	365	4.90	3,286	4.69	11,259	5.51
Age 10 - 14	324	4.35	3,312	4.72	11,437	5.60
Age 15 - 17	157	2.11	1,935	2.76	7,109	3.48
Age 18 - 20	210	2.82	1,916	2.73	6,457	3.16
Age 21 - 24	300	4.03	2,643	3.77	8,430	4.13
Age 25 - 34	1,122	15.07	8,270	11.80	23,923	11.71
Age 35 - 44	846	11.37	8,149	11.62	25,908	12.68
Age 45 - 49	400	5.37	4,560	6.50	14,102	6.90
Age 50 - 54	353	4.74	4,583	6.54	13,056	6.39
Age 55 - 59	306	4.11	4,478	6.39	11,978	5.86
Age 60 - 64	269	3.61	4,368	6.23	11,782	5.77
Age 65 - 74	798	10.72	8,375	11.95	21,541	10.55
Age 75 - 84	1,031	13.85	7,573	10.80	18,188	8.90
Age 85 and over	564	7.58	3,309	4.72	7,513	3.68
2007 Est. Median Age, Female	45.01		47.40		43.47	
2007 Est. Average Age, Female	46.96		46.39		43.37	

CLARITAS

Prepared On: Tues Jul 17, 2007 Page 4 Of 12

Claritas Tech Support: 1 800 866 6511

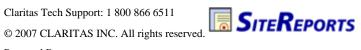
© 2007 CLARITAS INC. All rights reserved.



Radius:12610 WORLD PLAZA LN, FORT MYERS, FL 33907-3987, aggregate Radius:12610 WORLD PLAZA LN, FORT MYERS, FL 33907-3987, aggregate Radius:12610 WORLD PLAZA LN, FORT MYERS, FL 33907-3987, aggregate

7 Est. Population Age 15+ by Marital Status*		0.00 - 1.00 miles **Radius** %		0.00 - 5.00 miles <i>Radius</i> %		0.00 - 10.00 miles <i>Radius</i> %	
,	12,331		116,088		331,067		
Total, Never Married	3,073	24.92	22,384	19.28	62,673	18.93	
Married, Spouse present	4,821	39.10	63,737	54.90	188,171	56.84	
Married, Spouse absent	955	7.74	5,104	4.40	14,108	4.20	
Widowed	1,680	13.62	11,378	9.80	28,036	8.4	
Divorced	1,801	14.61	13,484	11.62	38,078	11.5	
Males, Never Married	1,858	15.07	12,529	10.79	35,683	10.7	
Previously Married	1,321	10.71	9,433	8.13	25,901	7.8	
Females, Never Married	1,215	9.85	9,855	8.49	26,990	8.13	
Previously Married	2,459	19.94	17,335	14.93	46,196	13.9	
7 Est. Pop. Age 25+ by Educational Attainment*	10,916		102,691		285,539		
Less than 9th grade	649	5.95	3,958	3.85	13,251	4.6	
Some High School, no diploma	1,323	12.12	10,034	9.77	34,869	12.2	
High School Graduate (or GED)	2,854	26.15	28,243	27.50	91,196	31.9	
Some College, no degree	2,666	24.42	24,931	24.28	66,393	23.2	
Associate Degree	707	6.48	6,898	6.72	18,504	6.4	
Bachelor's Degree	1,845	16.90	18,409	17.93	39,780	13.9	
Master's Degree	534	4.89	6,010	5.85	13,293	4.6	
Professional School Degree	272	2.49	3,256	3.17	6,365	2.2	
Doctorate Degree	66	0.60	951	0.93	1,887	0.6	
ıseholds							
2012 Projection	7,637		74,148		202,561		
2007 Estimate	6,973		63,327		172,297		
2000 Census	6,212		48,729		130,650		
1990 Census	5,413		39,166		101,905		
Growth 2007-2012	9.52%		17.09%		17.57%		
Growth 2000-2007	12.25%		29.96%		31.88%		
Growth 1990-2000	14.76%		24.42%		28.21%		
7 Est. Households by Household Type	6,973		63,327		172,297		
Family Households	3,522	50.51	38,524	60.83	114,117	66.2	
Nonfamily Households	3,451	49.49	24,803	39.17	58,180	33.7	
7 Est. Group Quarters Population	472		2,545		5,010		

Prepared On: Tues Jul 17, 2007 Page 5 Of 12




Radius:12610 WORLD PLAZA LN, FORT MYERS, FL 33907-3987, aggregate Radius:12610 WORLD PLAZA LN, FORT MYERS, FL 33907-3987, aggregate Radius:12610 WORLD PLAZA LN, FORT MYERS, FL 33907-3987, aggregate

Description	0.00 - 1.00 m Radius		0.00 - 5.00 miles <i>Radius</i> %		0.00 - 10.00 m <i>Radius</i>	niles %
2007 Est. Households by Household Income	6,973		63,327		172,297	
Income Less than \$15,000	951	13.64	6,715	10.60	19,348	11.23
Income \$15,000 - \$24,999	1,154	16.55	7,275	11.49	19,474	11.30
Income \$25,000 - \$34,999	1,018	14.60	8,415	13.29	22,095	12.82
Income \$35,000 - \$49,999	1,302	18.67	11,086	17.51	30,392	17.64
Income \$50,000 - \$74,999	1,420	20.36	13,064	20.63	36,314	21.08
Income \$75,000 - \$99,999	526	7.54	6,605	10.43	19,181	11.13
Income \$100,000 - \$149,999	424	6.08	5,993	9.46	15,983	9.28
Income \$150,000 - \$249,999	139	1.99	2,630	4.15	6,254	3.63
Income \$250,000 - \$499,999	33	0.47	1,026	1.62	2,203	1.28
Income \$500,000 and more	8	0.11	518	0.82	1,052	0.61
2007 Est. Average Household Income	\$49,276		\$66,237		\$63,431	
2007 Est. Median Household Income	\$39,202		\$47,527		\$47,453	
2007 Est. Per Capita Income	\$24,111		\$31,229		\$27,500	
2007 Est. Household Type, Presence Own Children*	6,973		63,327		172,297	
Single Male Householder	1,042	14.94	7,760	12.25	18,766	10.89
Single Female Householder	1,738	24.92	12,342	19.49	27,936	16.21
Married-Couple Family, own children	698	10.01	8,064	12.73	28,413	16.49
Married-Couple Family, no own children	1,871	26.83	23,367	36.90	63,812	37.04
Male Householder, own children	134	1.92	934	1.47	3,170	1.84
Male Householder, no own children	155	2.22	993	1.57	2,738	1.59
Female Householder, own children	410	5.88	2,963	4.68	9,677	5.62
Female Householder, no own children	254	3.64	2,203	3.48	6,308	3.66
Nonfamily, Male Householder	418	5.99	2,817	4.45	6,977	4.05
Nonfamily, Female Householder	253	3.63	1,883	2.97	4,501	2.61
2007 Est. Households by Household Size*	6,973		63,327		172,297	
1-person household	2,780	39.87	20,102	31.74	46,702	27.11
2-person household	2,630	37.72	28,002	44.22	73,366	42.58
3-person household	755	10.83	7,479	11.81	23,632	13.72
4-person household	453	6.50	4,886	7.72	17,373	10.08
5-person household	209	3.00	1,893	2.99	7,244	4.20
6-person household	84	1.20	632	1.00	2,632	1.53
7 or more person household	62	0.89	332	0.52	1,348	0.78
2007 Est. Average Household Size	2.03		2.12		2.30	



Prepared On: Tues Jul 17, 2007 Page 6 Of 12



Radius:12610 WORLD PLAZA LN, FORT MYERS, FL 33907-3987, aggregate Radius:12610 WORLD PLAZA LN, FORT MYERS, FL 33907-3987, aggregate Radius:12610 WORLD PLAZA LN, FORT MYERS, FL 33907-3987, aggregate

Description	0.00 - 1.00 n <i>Radius</i>		0.00 - 5.00 m <i>Radius</i>	iles %	0.00 - 10.00 n <i>Radius</i>	niles %
2007 Est. Households by Presence of People*	6,973		63,327		172,297	
Households with 1 or more People under Age 18:						
Married-Couple Family	730	10.47	8,439	13.33	29,905	17.36
Other Family, Male Householder	160	2.29	1,075	1.70	3,585	2.08
Other Family, Female Householder	442	6.34	3,309	5.23	11,049	6.41
Nonfamily, Male Householder	33	0.47	185	0.29	660	0.38
Nonfamily, Female Householder	9	0.13	53	0.08	174	0.10
Households no People under Age 18:						
Married-Couple Family	1,839	26.37	22,991	36.31	62,320	36.17
Other Family, Male Householder	128	1.84	852	1.35	2,323	1.35
Other Family, Female Householder	222	3.18	1,858	2.93	4,936	2.86
Nonfamily, Male Householder	1,427	20.46	10,393	16.41	25,083	14.56
Nonfamily, Female Householder	1,983	28.44	14,171	22.38	32,263	18.73
2007 Est. Households by Number of Vehicles*	6,973		63,327		172,297	
No Vehicles	743	10.66	3,939	6.22	10,406	6.04
1 Vehicle	3,748	53.75	30,201	47.69	77,343	44.89
2 Vehicles	2,096	30.06	23,787	37.56	67,622	39.25
3 Vehicles	339	4.86	4,423	6.98	12,998	7.54
4 Vehicles	45	0.65	765	1.21	3,063	1.78
5 or more Vehicles	2	0.03	212	0.33	865	0.50
2007 Est. Average Number of Vehicles*	1.31		1.51		1.56	
Family Households						
2012 Projection	3,814		44,977		134,219	
2007 Estimate	3,522		38,524		114,117	
2000 Census	3,222		29,889		86,462	
1990 Census	3,289		25,896		71,229	
Growth 2007-2012	8.29%		16.75%		17.62%	
Growth 2000-2007	9.31%		28.89%		31.99%	
Growth 1990-2000	-2.04%		15.42%		21.39%	



Prepared On: Tues Jul 17, 2007 Page Of 12 © 2007 CLARITAS INC. All rights reserved.

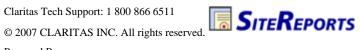
Prepared By:

Prepared For:

Radius:12610 WORLD PLAZA LN, FORT MYERS, FL 33907-3987, aggregate Radius:12610 WORLD PLAZA LN, FORT MYERS, FL 33907-3987, aggregate Radius:12610 WORLD PLAZA LN, FORT MYERS, FL 33907-3987, aggregate

Description	0.00 - 1.00 m Radius	niles	0.00 - 5.00 m Radius	niles %	0.00 - 10.00 n <i>Radius</i>	niles %
2007 Est. Family Households by Household Income	3,522		38,524		114,117	
Income Less than \$15,000	308	8.75	2,033	5.28	7,420	6.50
Income \$15,000 - \$24,999	422	11.98	3,042	7.90	9,279	8.13
Income \$25,000 - \$34,999	457	12.98	4,087	10.61	12,408	10.87
Income \$35,000 - \$49,999	637	18.09	6,608	17.15	19,944	17.48
Income \$50,000 - \$74,999	843	23.94	8,913	23.14	27,164	23.80
Income \$75,000 - \$99,999	370	10.51	5,417	14.06	16,350	14.33
Income \$100,000 - \$149,999	360	10.22	4,939	12.82	13,424	11.76
Income \$150,000 - \$249,999	104	2.95	2,159	5.60	5,313	4.66
Income \$250,000 - \$499,999	18	0.51	854	2.22	1,855	1.63
Income \$500,000 and more	2	0.06	472	1.23	959	0.84
2007 Est. Average Family Household Income	\$58,865		\$80,258		\$73,818	
2007 Est. Median Family Household Income	\$48,495		\$59,795		\$57,369	
2007 Est. Families by Poverty Status*	3,522		38,524		114,117	
Income At or Above Poverty Level:						
Married-Couple Family, own children	686	19.48	8,335	21.64	28,778	25.22
Married-Couple Family, no own children	1,725	48.98	22,154	57.51	59,667	52.29
Male Householder, own children	143	4.06	901	2.34	3,124	2.74
Male Householder, no own children	97	2.75	690	1.79	1,802	1.58
Female Householder, own children	279	7.92	2,472	6.42	7,586	6.65
Female Householder, no own children	236	6.70	1,755	4.56	4,718	4.13
Income Below Poverty Level:						
Married-Couple Family, own children	107	3.04	402	1.04	1,707	1.50
Married-Couple Family, no own children	52	1.48	540	1.40	2,074	1.82
Male Householder, own children	45	1.28	278	0.72	788	0.69
Male Householder, no own children	2	0.06	57	0.15	193	0.17
Female Householder, own children	142	4.03	805	2.09	3,278	2.87
Female Householder, no own children	7	0.20	135	0.35	402	0.35
2007 Est. Pop Age 16+ by Employment Status*	12,240		114,708		326,079	
In Armed Forces	0	0.00	45	0.04	247	0.08
Civilian - Employed	6,587	53.82	59,523	51.89	175,960	53.96
Civilian - Unemployed	391	3.19	2,319	2.02	7,044	2.16
Not in Labor Force	5,263	43.00	52,821	46.05	142,827	43.80

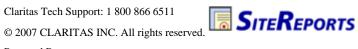
Prepared On: Tues Jul 17, 2007 Page 8 Of 12



Radius:12610 WORLD PLAZA LN, FORT MYERS, FL 33907-3987, aggregate Radius:12610 WORLD PLAZA LN, FORT MYERS, FL 33907-3987, aggregate Radius:12610 WORLD PLAZA LN, FORT MYERS, FL 33907-3987, aggregate

Description	Description 0.00 - 1.00 miles Radius %		0.00 - 5.00 miles <i>Radius</i> %		0.00 - 10.00 miles <i>Radius</i> %	
007 Est. Civ Employed Pop 16+ Class of Worker*	6,587		59,523		175,960	
For-Profit Private Workers	5,164	78.40	44,757	75.19	132,583	75.35
Non-Profit Private Workers	352	5.34	3,840	6.45	10,761	6.12
Local Government Workers	409	6.21	4,391	7.38	13,526	7.69
State Government Workers	217	3.29	1,757	2.95	4,983	2.83
Federal Government Workers	75	1.14	593	1.00	2,291	1.30
Self-Emp Workers	368	5.59	3,948	6.63	11,261	6.40
Unpaid Family Workers	2	0.03	236	0.40	556	0.32
007 Est. Civ Employed Pop 16+ by Occupation*	6,587		59,523		175,960	
Management, Business, and Financial Operations	745	11.31	8,528	14.33	21,831	12.41
Professional and Related Occupations	1,123	17.05	11,966	20.10	30,090	17.10
Service	1,429	21.69	10,452	17.56	31,510	17.91
Sales and Office	1,801	27.34	18,344	30.82	53,810	30.58
Farming, Fishing, and Forestry	28	0.43	187	0.31	944	0.54
Construction, Extraction and Maintainance	824	12.51	5,705	9.58	21,682	12.32
Production, Transportation and Material Moving	638	9.69	4,340	7.29	16,092	9.15
007 Est. Pop 16+ by Occupation Classification*	6,587		59,523		175,960	
Blue Collar	1,462	22.20	10,046	16.88	37,775	21.47
White Collar	3,668	55.69	38,763	65.12	105,592	60.01
Service and Farm	1,456	22.10	10,714	18.00	32,594	18.52
007 Est. Workers Age 16+, Transportation To Work*	6,476		58,563		172,610	
Drove Alone	5,058	78.10	47,054	80.35	138,734	80.37
Car Pooled	804	12.42	6,961	11.89	21,918	12.70
Public Transportation	93	1.44	530	0.91	1,337	0.77
Walked	182	2.81	985	1.68	2,238	1.30
Motorcycle	14	0.22	70	0.12	389	0.23
Bicycle	122	1.88	417	0.71	1,158	0.67
Other Means	49	0.76	406	0.69	1,460	0.85
Worked at Home	156	2.41	2,140	3.65	5,377	3.12
007 Est. Workers Age 16+ by Travel Time to Work*	6,320		56,423		167,233	
Less than 15 Minutes	2,024	32.03	18,967	33.62	46,057	27.54
15 - 29 Minutes	2,609	41.28	23,579	41.79	69,998	41.86
30 - 44 Minutes	1,024	16.20	8,654	15.34	32,595	19.49
45 - 59 Minutes	325	5.14	2,480	4.40	9,192	5.50
60 or more Minutes	339	5.36	2,743	4.86	9,391	5.62
007 Est. Average Travel Time to Work in Minutes*	24.24		23.60		25.77	

Prepared On: Tues Jul 17, 2007 Page Of 12



Radius:12610 WORLD PLAZA LN, FORT MYERS, FL 33907-3987, aggregate Radius:12610 WORLD PLAZA LN, FORT MYERS, FL 33907-3987, aggregate Radius:12610 WORLD PLAZA LN, FORT MYERS, FL 33907-3987, aggregate

Description	0.00 - 1.00 m Radius		0.00 - 5.00 m Radius	niles %	0.00 - 10.00 n Radius	
2007 Est. Tenure of Occupied Housing Units	6,973		63,327		172,297	
Owner Occupied	3,781	54.22	43,662	68.95	126,959	73.69
Renter Occupied	3,192	45.78	19,664	31.05	45,338	26.31
2007 Occ Housing Units, Avg Length of Residence	7		7		7	
2007 Est. All Owner-Occupied Housing Values	3,781		43,662		126,959	
Value Less than \$20,000	15	0.40	139	0.32	1,294	1.02
Value \$20,000 - \$39,999	6	0.16	236	0.54	1,711	1.35
Value \$40,000 - \$59,999	10	0.26	312	0.71	2,316	1.82
Value \$60,000 - \$79,999	50	1.32	814	1.86	3,323	2.62
Value \$80,000 - \$99,999	264	6.98	1,347	3.09	4,341	3.42
Value \$100,000 - \$149,999	961	25.42	5,001	11.45	14,740	11.61
Value \$150,000 - \$199,999	895	23.67	7,405	16.96	21,685	17.08
Value \$200,000 - \$299,999	1,057	27.96	11,336	25.96	35,566	28.01
Value \$300,000 - \$399,999	363	9.60	7,453	17.07	20,041	15.79
Value \$400,000 - \$499,999	56	1.48	3,475	7.96	8,391	6.61
Value \$500,000 - \$749,999	86	2.27	3,755	8.60	8,379	6.60
Value \$750,000 - \$999,999	7	0.19	1,279	2.93	2,865	2.26
Value \$1,000,000 or more	10	0.26	1,108	2.54	2,307	1.82
2007 Est. Median All Owner-Occupied Housing Value	\$182,617		\$258,009		\$239,559	
2007 Est. Housing Units by Units in Structure*	8,069		78,112		214,796	
1 Unit Attached	1,018	12.62	5,964	7.64	11,087	5.16
1 Unit Detached	1,537	19.05	32,564	41.69	110,179	51.29
2 Units	843	10.45	2,383	3.05	8,986	4.18
3 to 19 Units	3,088	38.27	23,635	30.26	39,439	18.36
20 to 49 Units	471	5.84	6,320	8.09	11,661	5.43
50 or More Units	1,077	13.35	4,272	5.47	8,259	3.85
Mobile Home or Trailer	25	0.31	2,921	3.74	24,370	11.35
Boat, RV, Van, etc.	9	0.11	53	0.07	815	0.38



Prepared On: Tues Jul 17, 2007 Page 10 Of 12

© 2007 CLARITAS INC. All rights reserved.



Radius:12610 WORLD PLAZA LN, FORT MYERS, FL 33907-3987, aggregate Radius:12610 WORLD PLAZA LN, FORT MYERS, FL 33907-3987, aggregate Radius:12610 WORLD PLAZA LN, FORT MYERS, FL 33907-3987, aggregate

Description	0.00 - 1.00 n <i>Radius</i>		0.00 - 5.00 m Radius	iles %	0.00 - 10.00 n Radius	
2007 Est. Housing Units by Year Structure Built	8,069		78,112		214,796	
Housing Units Built 1999 to 2007	1,103	13.67	22,146	28.35	61,073	28.43
Housing Unit Built 1995 to 1998	172	2.13	4,755	6.09	16,079	7.49
Housing Unit Built 1990 to 1994	380	4.71	5,793	7.42	18,299	8.52
Housing Unit Built 1980 to 1989	2,799	34.69	19,642	25.15	54,121	25.20
Housing Unit Built 1970 to 1979	2,416	29.94	15,007	19.21	37,364	17.40
Housing Unit Built 1960 to 1969	927	11.49	7,014	8.98	17,619	8.20
Housing Unit Built 1950 to 1959	184	2.28	2,544	3.26	6,484	3.02
Housing Unit Built 1940 to 1949	48	0.59	564	0.72	1,779	0.83
Housing Unit Built 1939 or Earlier	39	0.48	647	0.83	1,978	0.92
2007 Est. Median Year Structure Built **	1982		1987		1988	

^{*}In contrast to Claritas Demographic Estimates, "smoothed" data items are Census 2000 tables made consistent with current year estimated and 5 year projected base counts.





Claritas Tech Support: 1 800 866 6511

^{**1939} will appear when at least half of the Housing Units in this reports area were built in 1939 or earlier.

Appendix: Area Listing

Area Name:

Type: Radius Reporting Detail: Aggregate Reporting Level: Block Group

Radius Definition:

12610 WORLD PLAZA LN Latitude/Longitude 26.560100 -81.878752

FORT MYERS, FL 33907-3987 Radius 0.00 - 1.00

Area Name:

Type: Radius Reporting Detail: Aggregate Reporting Level: Block Group

Radius Definition:

12610 WORLD PLAZA LN Latitude/Longitude 26.560100 -81.878752

FORT MYERS, FL 33907-3987 Radius 0.00 - 5.00

Area Name:

Type: Radius Reporting Detail: Aggregate Reporting Level: Block Group

Radius Definition:

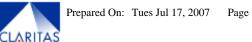
12610 WORLD PLAZA LN Latitude/Longitude 26.560100 -81.878752

FORT MYERS, FL 33907-3987 Radius 0.00 - 10.00

Project Information:

Site: 1

Order Number: 965425747



Of 12 Claritas Tech Support: 1 800 866 6511

© 2007 CLARITAS INC. All rights reserved.

Prepared By:

12

