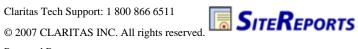
Radius:5571 ZIP DR, FORT MYERS, FL 33905-5015, aggregate Radius:5571 ZIP DR, FORT MYERS, FL 33905-5015, aggregate Radius:5571 ZIP DR, FORT MYERS, FL 33905-5015, aggregate

Description	0.00 - 1.00 n <i>Radius</i>		0.00 - 5.00 m Radius	iles %	0.00 - 10.00 n Radius	
opulation						
2012 Projection	5,657		79,091		302,516	
2007 Estimate	5,498		72,677		263,623	
2000 Census	5,407		64,977		210,984	
1990 Census	6,051		61,791		180,013	
Growth 2007-2012	2.89%		8.83%		14.75%	
Growth 2000-2007	1.68%		11.85%		24.95%	
Growth 1990-2000	-10.64%		5.16%		17.20%	
007 Est. Population by Single Race Classification	5,498		72,677		263,623	
White Alone	2,683	48.80	41,114	56.57	206,094	78.18
Black or African American Alone	1,509	27.45	21,830	30.04	32,667	12.39
American Indian and Alaska Native Alone	67	1.22	422	0.58	1,243	0.47
Asian Alone	16	0.29	538	0.74	3,603	1.37
Native Hawaiian and Other Pacific Islander Alone	2	0.04	109	0.15	278	0.11
Some Other Race Alone	973	17.70	6,358	8.75	13,688	5.19
Two or More Races	249	4.53	2,305	3.17	6,051	2.30
007 Est. Population Hispanic or Latino by Origin*	5,498		72,677		263,623	
Not Hispanic or Latino	2,846	51.76	56,655	77.95	221,241	83.92
Hispanic or Latino:	2,652	48.24	16,021	22.04	42,381	16.08
Mexican	1,424	53.70	6,830	42.63	13,403	31.63
Puerto Rican	584	22.02	4,959	30.95	14,456	34.11
Cuban	30	1.13	422	2.63	2,795	6.59
All Other Hispanic or Latino	614	23.15	3,810	23.78	11,728	27.67
007 Est. Hispanic or Latino by Single Race Class.	2,652		16,021		42,381	
White Alone	1,387	52.30	7,905	49.34	24,637	58.13
Black or African American Alone	48	1.81	554	3.46	1,382	3.26
American Indian and Alaska Native Alone	55	2.07	213	1.33	443	1.05
Asian Alone	0	0.00	20	0.12	59	0.14
Native Hawaiian and Other Pacific Islander Alone	0	0.00	57	0.36	68	0.16
Some Other Race Alone	969	36.54	6,228	38.87	13,296	31.37
Two or More Races	192	7.24	1,044	6.52	2,496	5.89



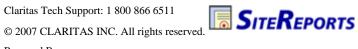
Prepared On: Wed May 16, 2007 Page Of 12



Radius:5571 ZIP DR, FORT MYERS, FL 33905-5015, aggregate Radius:5571 ZIP DR, FORT MYERS, FL 33905-5015, aggregate Radius:5571 ZIP DR, FORT MYERS, FL 33905-5015, aggregate

Description	0.00 - 1.00 miles <i>Radius</i> %		0.00 - 5.00 miles <i>Radius</i> %				0.00 - 10.00 n Radius	niles %
2007 Est. Pop. Asian Alone Race by Category*	16		538		3,603			
Chinese, except Taiwanese	2	12.50	62	11.52	470	13.04		
Filipino	1	6.25	70	13.01	773	21.45		
Japanese	0	0.00	31	5.76	146	4.05		
Asian Indian	4	25.00	176	32.71	940	26.09		
Korean	0	0.00	53	9.85	367	10.19		
Vietnamese	1	6.25	42	7.81	319	8.85		
Cambodian	0	0.00	4	0.74	7	0.19		
Hmong	2	12.50	5	0.93	5	0.14		
Laotian	4	25.00	49	9.11	177	4.91		
Thai	0	0.00	8	1.49	92	2.55		
Other Asian	0	0.00	28	5.20	245	6.80		
Two or more Asian categories	1	6.25	9	1.67	62	1.72		
2007 Est. Population by Ancestry	5,498		72,677		263,623			
Pop, Arab	0	0.00	93	0.13	730	0.28		
Pop, Czech	9	0.16	204	0.28	1,104	0.42		
Pop, Danish	14	0.25	119	0.16	624	0.24		
Pop, Dutch	28	0.51	543	0.75	2,905	1.10		
Pop, English	174	3.16	4,012	5.52	21,372	8.11		
Pop, French (except Basque)	41	0.75	1,054	1.45	5,643	2.14		
Pop, French Canadian	32	0.58	498	0.69	2,324	0.88		
Pop, German	295	5.37	5,611	7.72	30,831	11.70		
Pop, Greek	0	0.00	103	0.14	1,032	0.39		
Pop, Hungarian	14	0.25	203	0.28	1,208	0.46		
Pop, Irish	169	3.07	3,648	5.02	21,166	8.03		
Pop, Italian	107	1.95	2,153	2.96	16,170	6.13		
Pop, Lithuanian	2	0.04	46	0.06	576	0.22		
Pop, United States or American	414	7.53	6,371	8.77	23,692	8.99		
Pop, Norwegian	6	0.11	425	0.58	2,025	0.77		
Pop, Polish	18	0.33	817	1.12	5,598	2.12		
Pop, Portuguese	3	0.05	211	0.29	773	0.29		
Pop, Russian	10	0.18	184	0.25	1,084	0.41		
Pop, Scottish	11	0.20	561	0.77	3,248	1.23		
Pop, Scotch-Irish	21	0.38	586	0.81	3,288	1.25		
Pop, Slovak	0	0.00	91	0.13	607	0.23		
Pop, Subsaharan African	42	0.76	530	0.73	715	0.27		
Pop, Swedish	6	0.11	399	0.55	1,999	0.76		
Pop, Swiss	0	0.00	25	0.03	444	0.17		
Pop, Ukrainian	3	0.05	76	0.10	496	0.19		
Pop, Welsh	3	0.05	215	0.30	1,019	0.39		
Pop, West Indian (exc Hisp groups)	37	0.67	1,928	2.65	4,612	1.75		

Prepared On: Wed May 16, 2007 Page 2 Of 12




Radius:5571 ZIP DR, FORT MYERS, FL 33905-5015, aggregate Radius:5571 ZIP DR, FORT MYERS, FL 33905-5015, aggregate Radius:5571 ZIP DR, FORT MYERS, FL 33905-5015, aggregate

Description	Description $ \begin{array}{c} 0.00 - 1.00 \text{ miles} \\ Radius \hspace{0.5cm} \% \end{array} \begin{array}{c} 0.00 - 5.00 \text{ miles} \\ Radius \hspace{0.5cm} \% \end{array} $			0.00 - 10.00 miles **Radius 9		
Est. Population by Ancestry						
Pop, Other ancestries	2,958	53.80	26,846	36.94	56,410	21.4
Pop, Ancestry Unclassified	1,079	19.63	15,127	20.81	51,927	19.7
Est. Pop Age 5+ by Language Spoken At Home	5,034		66,846		246,621	
Speak Only English at Home	3,194	63.45	53,701	80.34	211,197	85.6
Speak Asian/Pacific Islander Language at Home	5	0.10	277	0.41	1,545	0.6
Speak IndoEuropean Language at Home	38	0.75	2,878	4.31	10,136	4.1
Speak Spanish at Home	1,756	34.88	9,743	14.58	22,936	9.3
Speak Other Language at Home	41	0.81	247	0.37	806	0.3
Est. Population by Sex	5,498		72,677		263,623	
Male	2,893	52.62	36,803	50.64	130,430	49.4
Female	2,605	47.38	35,874	49.36	133,192	50.5
Male/Female Ratio	1.11		1.03		0.98	
Est. Population by Age	5,498		72,677		263,623	
Age 0 - 4	464	8.44	5,831	8.02	17,001	6.4
Age 5 - 9	401	7.29	5,203	7.16	16,354	6.2
Age 10 - 14	448	8.15	5,169	7.11	16,431	6.2
Age 15 - 17	250	4.55	2,825	3.89	9,872	3.7
Age 18 - 20	278	5.06	3,080	4.24	9,142	3.4
Age 21 - 24	354	6.44	4,101	5.64	12,570	4.7
Age 25 - 34	984	17.90	11,339	15.60	35,475	13.4
Age 35 - 44	759	13.81	9,563	13.16	34,684	13.1
Age 45 - 49	311	5.66	4,659	6.41	17,961	6.8
Age 50 - 54	270	4.91	3,904	5.37	15,959	6.0
Age 55 - 59	219	3.98	3,105	4.27	13,500	5.1
Age 60 - 64	192	3.49	2,882	3.97	12,607	4.7
Age 65 - 74	298	5.42	5,104	7.02	24,728	9.3
Age 75 - 84	201	3.66	4,056	5.58	19,841	7.5
Age 85 and over	69	1.26	1,857	2.56	7,496	2.8
Age 16 and over	4,099	74.55	55,531	76.41	210,471	79.8
Age 18 and over	3,934	71.55	53,649	73.82	203,964	77.3
Age 21 and over	3,657	66.52	50,568	69.58	194,821	73.9
Age 65 and over	568	10.33	11,017	15.16	52,065	19.7
Est. Median Age	30.63		33.93		39.31	
' Est. Average Age	33.40		36.76		40.55	



Prepared On: Wed May 16, 2007 Page 3 Of 12




Radius:5571 ZIP DR, FORT MYERS, FL 33905-5015, aggregate Radius:5571 ZIP DR, FORT MYERS, FL 33905-5015, aggregate Radius:5571 ZIP DR, FORT MYERS, FL 33905-5015, aggregate

Description	0.00 - 1.00 n <i>Radius</i>		0.00 - 5.00 m Radius	iles %	0.00 - 10.00 n <i>Radius</i>	niles 9
7 Est. Male Population by Age	2,893		36,803		130,430	
Age 0 - 4	227	7.85	2,956	8.03	8,677	6.6
Age 5 - 9	200	6.91	2,683	7.29	8,422	6.4
Age 10 - 14	222	7.67	2,711	7.37	8,510	6.5
Age 15 - 17	124	4.29	1,470	3.99	5,109	3.9
Age 18 - 20	162	5.60	1,626	4.42	4,688	3.5
Age 21 - 24	211	7.29	2,247	6.11	6,696	5.1
Age 25 - 34	568	19.63	5,974	16.23	18,421	14.1
Age 35 - 44	432	14.93	5,087	13.82	17,733	13.6
Age 45 - 49	174	6.01	2,405	6.53	8,969	6.8
Age 50 - 54	139	4.80	1,993	5.42	7,862	6.0
Age 55 - 59	103	3.56	1,515	4.12	6,594	5.0
Age 60 - 64	82	2.83	1,343	3.65	5,725	4.3
Age 65 - 74	134	4.63	2,373	6.45	11,390	8.7
Age 75 - 84	85	2.94	1,721	4.68	8,825	6.7
Age 85 and over	29	1.00	700	1.90	2,810	2.1
7 Est. Median Age, Male	30.28		32.88		37.65	
7 Est. Average Age, Male	32.68		35.50		39.17	
7 Est. Female Population by Age	2,605		35,874		133,192	
7 Est. Female Population by Age Age 0 - 4	2,605	9.10	35,874 2,875	8.01	133,192 8,324	6.2
Age 0 - 4		9.10 7.72	2,875	8.01 7.02		
Age 0 - 4 Age 5 - 9	237		2,875 2,520		8,324	6.2 5.9 5.9
Age 0 - 4 Age 5 - 9 Age 10 - 14	237 201	7.72	2,875 2,520 2,458	7.02	8,324 7,932	5.9 5.9
Age 0 - 4 Age 5 - 9 Age 10 - 14 Age 15 - 17	237 201 226	7.72 8.68	2,875 2,520 2,458 1,355	7.02 6.85	8,324 7,932 7,921	5.9 5.9 3.5
Age 0 - 4 Age 5 - 9 Age 10 - 14 Age 15 - 17 Age 18 - 20	237 201 226 125	7.72 8.68 4.80 4.45	2,875 2,520 2,458 1,355 1,455	7.02 6.85 3.78	8,324 7,932 7,921 4,763 4,454	5.9
Age 0 - 4 Age 5 - 9 Age 10 - 14 Age 15 - 17 Age 18 - 20 Age 21 - 24	237 201 226 125 116	7.72 8.68 4.80 4.45 5.53	2,875 2,520 2,458 1,355 1,455 1,854	7.02 6.85 3.78 4.06	8,324 7,932 7,921 4,763	5.9 5.9 3.5 3.3
Age 0 - 4 Age 5 - 9 Age 10 - 14 Age 15 - 17 Age 18 - 20 Age 21 - 24 Age 25 - 34	237 201 226 125 116 144 417	7.72 8.68 4.80 4.45 5.53 16.01	2,875 2,520 2,458 1,355 1,455 1,854 5,365	7.02 6.85 3.78 4.06 5.17 14.96	8,324 7,932 7,921 4,763 4,454 5,874 17,054	5.9 5.9 3.5 3.3 4.4
Age 0 - 4 Age 5 - 9 Age 10 - 14 Age 15 - 17 Age 18 - 20 Age 21 - 24	237 201 226 125 116 144	7.72 8.68 4.80 4.45 5.53	2,875 2,520 2,458 1,355 1,455 1,854	7.02 6.85 3.78 4.06 5.17	8,324 7,932 7,921 4,763 4,454 5,874	5.9 5.9 3.3 3.3 4.4 12.8 12.7
Age 0 - 4 Age 5 - 9 Age 10 - 14 Age 15 - 17 Age 18 - 20 Age 21 - 24 Age 25 - 34 Age 35 - 44	237 201 226 125 116 144 417 327 137	7.72 8.68 4.80 4.45 5.53 16.01 12.55	2,875 2,520 2,458 1,355 1,455 1,854 5,365 4,476 2,254	7.02 6.85 3.78 4.06 5.17 14.96 12.48 6.28	8,324 7,932 7,921 4,763 4,454 5,874 17,054 16,951 8,992	5.9 5.9 3.3 4.4 12.3 6.3
Age 0 - 4 Age 5 - 9 Age 10 - 14 Age 15 - 17 Age 18 - 20 Age 21 - 24 Age 25 - 34 Age 35 - 44 Age 45 - 49	237 201 226 125 116 144 417 327	7.72 8.68 4.80 4.45 5.53 16.01 12.55 5.26	2,875 2,520 2,458 1,355 1,455 1,854 5,365 4,476	7.02 6.85 3.78 4.06 5.17 14.96 12.48	8,324 7,932 7,921 4,763 4,454 5,874 17,054 16,951	5.9 5.9 3.3 4.4 12.8
Age 0 - 4 Age 5 - 9 Age 10 - 14 Age 15 - 17 Age 18 - 20 Age 21 - 24 Age 25 - 34 Age 35 - 44 Age 45 - 49 Age 50 - 54	237 201 226 125 116 144 417 327 137	7.72 8.68 4.80 4.45 5.53 16.01 12.55 5.26 5.03	2,875 2,520 2,458 1,355 1,455 1,854 5,365 4,476 2,254 1,911	7.02 6.85 3.78 4.06 5.17 14.96 12.48 6.28 5.33	8,324 7,932 7,921 4,763 4,454 5,874 17,054 16,951 8,992 8,098	5.9 5.9 3.3 4.4 12.9 6.7 6.0 5.1
Age 0 - 4 Age 5 - 9 Age 10 - 14 Age 15 - 17 Age 18 - 20 Age 21 - 24 Age 25 - 34 Age 35 - 44 Age 45 - 49 Age 50 - 54 Age 55 - 59	237 201 226 125 116 144 417 327 137 131	7.72 8.68 4.80 4.45 5.53 16.01 12.55 5.26 5.03 4.41	2,875 2,520 2,458 1,355 1,455 1,854 5,365 4,476 2,254 1,911 1,590	7.02 6.85 3.78 4.06 5.17 14.96 12.48 6.28 5.33 4.43	8,324 7,932 7,921 4,763 4,454 5,874 17,054 16,951 8,992 8,098 6,906	5.9 5.9 3.5 3.3 4.4 12.1 6.7 6.0
Age 0 - 4 Age 5 - 9 Age 10 - 14 Age 15 - 17 Age 18 - 20 Age 21 - 24 Age 25 - 34 Age 35 - 44 Age 45 - 49 Age 50 - 54 Age 55 - 59 Age 60 - 64 Age 65 - 74	237 201 226 125 116 144 417 327 137 131 115 110	7.72 8.68 4.80 4.45 5.53 16.01 12.55 5.26 5.03 4.41 4.22 6.30	2,875 2,520 2,458 1,355 1,455 1,854 5,365 4,476 2,254 1,911 1,590 1,538 2,731	7.02 6.85 3.78 4.06 5.17 14.96 12.48 6.28 5.33 4.43 4.29 7.61	8,324 7,932 7,921 4,763 4,454 5,874 17,054 16,951 8,992 8,098 6,906 6,882 13,338	5.9 3.3 4.4 12. 6.6 5. 5. 10.
Age 0 - 4 Age 5 - 9 Age 10 - 14 Age 15 - 17 Age 18 - 20 Age 21 - 24 Age 25 - 34 Age 35 - 44 Age 45 - 49 Age 50 - 54 Age 55 - 59 Age 60 - 64	237 201 226 125 116 144 417 327 137 131 115	7.72 8.68 4.80 4.45 5.53 16.01 12.55 5.26 5.03 4.41 4.22	2,875 2,520 2,458 1,355 1,455 1,854 5,365 4,476 2,254 1,911 1,590 1,538	7.02 6.85 3.78 4.06 5.17 14.96 12.48 6.28 5.33 4.43 4.29	8,324 7,932 7,921 4,763 4,454 5,874 17,054 16,951 8,992 8,098 6,906 6,882	5.9.5.3.3.4.4.4.4.12126.7.555
Age 0 - 4 Age 5 - 9 Age 10 - 14 Age 15 - 17 Age 18 - 20 Age 21 - 24 Age 25 - 34 Age 35 - 44 Age 45 - 49 Age 50 - 54 Age 55 - 59 Age 60 - 64 Age 65 - 74 Age 75 - 84	237 201 226 125 116 144 417 327 137 131 115 110 164 115	7.72 8.68 4.80 4.45 5.53 16.01 12.55 5.26 5.03 4.41 4.22 6.30 4.41	2,875 2,520 2,458 1,355 1,455 1,854 5,365 4,476 2,254 1,911 1,590 1,538 2,731 2,335	7.02 6.85 3.78 4.06 5.17 14.96 12.48 6.28 5.33 4.43 4.29 7.61 6.51	8,324 7,932 7,921 4,763 4,454 5,874 17,054 16,951 8,992 8,098 6,906 6,882 13,338 11,016	5.9 5.9 3.3 4.4 12.3 6.3 6.0 5.1



Prepared On: Wed May 16, 2007 Page 4 Of 12

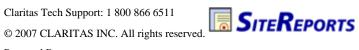


Radius:5571 ZIP DR, FORT MYERS, FL 33905-5015, aggregate Radius:5571 ZIP DR, FORT MYERS, FL 33905-5015, aggregate Radius:5571 ZIP DR, FORT MYERS, FL 33905-5015, aggregate

Description		0.00 - 1.00 miles <i>Radius</i> %		iles %	0.00 - 10.00 m <i>Radius</i>	
Est. Population Age 15+ by Marital Status*	4,184		56,474		213,836	
Total, Never Married	1,382	33.03	15,946	28.24	45,236	21.1
Married, Spouse present	1,685	40.27	24,183	42.82	114,352	53.4
Married, Spouse absent	406	9.70	4,255	7.53	10,493	4.9
Widowed	231	5.52	4,897	8.67	18,494	8.6
Divorced	481	11.50	7,193	12.74	25,261	11.8
Males, Never Married	907	21.68	9,160	16.22	25,787	12.0
Previously Married	281	6.72	5,354	9.48	17,653	8.2
Females, Never Married	474	11.33	6,785	12.01	19,450	9.1
Previously Married	570	13.62	8,619	15.26	30,629	14.3
Est. Pop. Age 25+ by Educational Attainment*	3,303		46,468		182,251	
Less than 9th grade	819	24.80	5,494	11.82	11,123	6.1
Some High School, no diploma	848	25.67	10,214	21.98	26,859	14.
High School Graduate (or GED)	1,024	31.00	15,733	33.86	59,414	32.
Some College, no degree	360	10.90	8,042	17.31	39,634	21.
Associate Degree	90	2.72	1,970	4.24	11,011	6.0
Bachelor's Degree	107	3.24	3,241	6.97	22,159	12.
Master's Degree	38	1.15	1,198	2.58	7,346	4.0
Professional School Degree	15	0.45	432	0.93	3,594	1.9
Doctorate Degree	1	0.03	143	0.31	1,111	0.6
seholds						
2012 Projection	1,884		31,548		127,698	
2007 Estimate	1,823		28,657		110,548	
2000 Census	1,771		25,141		87,391	
1990 Census	2,048		23,467		72,856	
Growth 2007-2012	3.35%		10.09%		15.51%	
Growth 2000-2007	2.94%		13.99%		26.50%	
Growth 1990-2000	-13.53%		7.13%		19.95%	
Est. Households by Household Type	1,823		28,657		110,548	
Family Households	1,225	67.20	17,608	61.44	72,182	65.
Nonfamily Households	598	32.80	11,048	38.55	38,366	34.
Est. Group Quarters Population	41		2,145		4,111	



Prepared On: Wed May 16, 2007 Page 5 Of 12

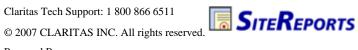


Radius:5571 ZIP DR, FORT MYERS, FL 33905-5015, aggregate Radius:5571 ZIP DR, FORT MYERS, FL 33905-5015, aggregate Radius:5571 ZIP DR, FORT MYERS, FL 33905-5015, aggregate

Description	0.00 - 1.00 m <i>Radius</i>	niles	0.00 - 5.00 m <i>Radius</i>	iles %	0.00 - 10.00 n Radius	niles %
2007 Est. Households by Household Income	1,823		28,657		110,548	
Income Less than \$15,000	350	19.20	5,877	20.51	14,155	12.80
Income \$15,000 - \$24,999	303	16.62	4,765	16.63	14,127	12.78
Income \$25,000 - \$34,999	269	14.76	4,434	15.47	15,232	13.78
Income \$35,000 - \$49,999	331	18.16	5,144	17.95	20,078	18.16
Income \$50,000 - \$74,999	301	16.51	4,470	15.60	22,399	20.26
Income \$75,000 - \$99,999	151	8.28	1,989	6.94	11,015	9.96
Income \$100,000 - \$149,999	74	4.06	1,470	5.13	8,842	8.00
Income \$150,000 - \$249,999	41	2.25	361	1.26	3,163	2.86
Income \$250,000 - \$499,999	2	0.11	128	0.45	1,138	1.03
Income \$500,000 and more	0	0.00	18	0.06	400	0.36
2007 Est. Average Household Income	\$43,601		\$43,291		\$57,523	
2007 Est. Median Household Income	\$34,574		\$33,312		\$43,786	
2007 Est. Per Capita Income	\$14,502		\$17,399		\$24,399	
2007 Est. Household Type, Presence Own Children*	1,823		28,657		110,548	
Single Male Householder	195	10.70	3,962	13.83	12,689	11.48
Single Female Householder	247	13.55	4,684	16.35	17,886	16.18
Married-Couple Family, own children	327	17.94	3,930	13.71	18,034	16.31
Married-Couple Family, no own children	449	24.63	7,499	26.17	37,852	34.24
Male Householder, own children	66	3.62	763	2.66	2,324	2.10
Male Householder, no own children	79	4.33	713	2.49	2,003	1.81
Female Householder, own children	182	9.98	3,099	10.81	7,405	6.70
Female Householder, no own children	122	6.69	1,604	5.60	4,563	4.13
Nonfamily, Male Householder	117	6.42	1,542	5.38	4,730	4.28
Nonfamily, Female Householder	39	2.14	861	3.00	3,060	2.77
2007 Est. Households by Household Size*	1,823		28,657		110,548	
1-person household	441	24.19	8,646	30.17	30,576	27.66
2-person household	497	27.26	9,847	34.36	44,624	40.37
3-person household	261	14.32	4,116	14.36	15,600	14.11
4-person household	259	14.21	2,985	10.42	11,307	10.23
5-person household	166	9.11	1,670	5.83	5,179	4.68
6-person household	107	5.87	803	2.80	2,083	1.88
7 or more person household	92	5.05	590	2.06	1,179	1.07
2007 Est. Average Household Size	2.99		2.46		2.35	



Prepared On: Wed May 16, 2007 Page 6 Of 12




Radius:5571 ZIP DR, FORT MYERS, FL 33905-5015, aggregate Radius:5571 ZIP DR, FORT MYERS, FL 33905-5015, aggregate Radius:5571 ZIP DR, FORT MYERS, FL 33905-5015, aggregate

Description	0.00 - 1.00 n		0.00 - 5.00 m		0.00 - 10.00 n	
2 dott-priori	Radius	%	Radius	%	Radius	%
2007 Est. Households by Presence of People*	1,823		28,657		110,548	
Households with 1 or more People under Age 18:						
Married-Couple Family	371	20.35	4,312	15.05	19,203	17.37
Other Family, Male Householder	84	4.61	914	3.19	2,678	2.42
Other Family, Female Householder	238	13.06	3,687	12.87	8,580	7.76
Nonfamily, Male Householder	24	1.32	168	0.59	464	0.42
Nonfamily, Female Householder	3	0.16	47	0.16	131	0.12
Households no People under Age 18:						
Married-Couple Family	405	22.22	7,117	24.84	36,684	33.18
Other Family, Male Householder	60	3.29	562	1.96	1,650	1.49
Other Family, Female Householder	66	3.62	1,016	3.55	3,388	3.06
Nonfamily, Male Householder	288	15.80	5,336	18.62	16,956	15.34
Nonfamily, Female Householder	284	15.58	5,498	19.19	20,815	18.83
2007 Est. Households by Number of Vehicles*	1,823		28,657		110,548	
No Vehicles	224	12.29	3,813	13.31	7,964	7.20
1 Vehicle	850	46.63	13,718	47.87	50,421	45.61
2 Vehicles	550	30.17	8,361	29.18	40,144	36.31
3 Vehicles	95	5.21	1,894	6.61	8,951	8.10
4 Vehicles	81	4.44	613	2.14	2,287	2.07
5 or more Vehicles	22	1.21	257	0.90	781	0.71
2007 Est. Average Number of Vehicles*	1.48		1.40		1.55	
Family Households						
2012 Projection	1,260		19,199		83,314	
2007 Estimate	1,225		17,608		72,182	
2000 Census	1,209		15,805		57,252	
1990 Census	1,469		15,865		51,016	
Growth 2007-2012	2.86%		9.04%		15.42%	
Growth 2000-2007	1.32%		11.41%		26.08%	
Growth 1990-2000	-17.70%		-0.38%		12.22%	



Prepared On: Wed May 16, 2007 Page Of 12




Radius:5571 ZIP DR, FORT MYERS, FL 33905-5015, aggregate Radius:5571 ZIP DR, FORT MYERS, FL 33905-5015, aggregate Radius:5571 ZIP DR, FORT MYERS, FL 33905-5015, aggregate

Radius:55/1 ZIP DR, FORT MY ERS, FL 33905-5015, aggr	0	.,	0.00 7.00	.,	0.00 10.00 10.0		
Description	0.00 - 1.00 m		0.00 - 5.00 m		0.00 - 10.00 n		
	Radius	%	Radius	%	Radius	%	
2007 Est. Family Households by Household Income	1,225		17,608		72,182		
Income Less than \$15,000	185	15.10	2,793	15.86	5,851	8.11	
Income \$15,000 - \$24,999	185	15.10	2,447	13.90	7,067	9.79	
Income \$25,000 - \$34,999	193	15.76	2,643	15.01	8,823	12.22	
Income \$35,000 - \$49,999	209	17.06	3,295	18.71	13,132	18.19	
Income \$50,000 - \$74,999	230	18.78	3,283	18.64	16,818	23.30	
Income \$75,000 - \$99,999	128	10.45	1,664	9.45	9,354	12.96	
Income \$100,000 - \$149,999	63	5.14	1,126	6.39	7,312	10.13	
Income \$150,000 - \$249,999	30	2.45	265	1.50	2,581	3.58	
Income \$250,000 - \$499,999	2	0.16	81	0.46	891	1.23	
Income \$500,000 and more	0	0.00	11	0.06	352	0.49	
2007 Est. Average Family Household Income	\$48,090		\$48,720		\$66,026		
2007 E 4 M. P. E. T. Y	ф20. 57.1		Ф20 104		ф 71 010		
2007 Est. Median Family Household Income	\$38,571		\$39,194		\$51,810		
2007 Est. Families by Poverty Status*	1,225		17,608		72,182		
Income At or Above Poverty Level:							
Married-Couple Family, own children	282	23.02	3,695	20.98	18,066	25.03	
Married-Couple Family, no own children	365	29.80	6,845	38.87	35,229	48.81	
Male Householder, own children	94	7.67	725	4.12	2,207	3.06	
Male Householder, no own children	31	2.53	382	2.17	1,268	1.76	
Female Householder, own children	148	12.08	1,892	10.75	5,512	7.64	
Female Householder, no own children	51	4.16	817	4.64	3,198	4.43	
Income Below Poverty Level:							
Married-Couple Family, own children	107	8.73	548	3.11	1,308	1.81	
Married-Couple Family, no own children	23	1.88	341	1.94	1,284	1.78	
Male Householder, own children	16	1.31	298	1.69	711	0.99	
Male Householder, no own children	4	0.33	72	0.41	142	0.20	
Female Householder, own children	95	7.76	1,786	10.14	2,939	4.07	
Female Householder, no own children	11	0.90	208	1.18	319	0.44	
2007 Est. Pop Age 16+ by Employment Status*	4,099		55,531		210,471		
In Armed Forces	10	0.24	59	0.11	167	0.08	
Civilian - Employed	2,406	58.70	29,213	52.61	114,751	54.52	
Civilian - Unemployed	163	3.98	2,051	3.69	5,250	2.49	
Not in Labor Force	1,519	37.06	24,208	43.59	90,303	42.91	



Prepared On: Wed May 16, 2007 Page 8 Of 12




Radius:5571 ZIP DR, FORT MYERS, FL 33905-5015, aggregate Radius:5571 ZIP DR, FORT MYERS, FL 33905-5015, aggregate Radius:5571 ZIP DR, FORT MYERS, FL 33905-5015, aggregate

Description	0.00 - 1.00 m Radius	iles %	0.00 - 5.00 m <i>Radius</i>	iles %	0.00 - 10.00 m <i>Radius</i>	niles %
007 Est. Civ Employed Pop 16+ Class of Worker*	2,406		29,213		114,751	
For-Profit Private Workers	1,839	76.43	22,021	75.38	86,263	75.17
Non-Profit Private Workers	124	5.15	1,730	5.92	7,289	6.35
Local Government Workers	208	8.65	2,429	8.31	9,098	7.93
State Government Workers	122	5.07	1,050	3.59	3,384	2.95
Federal Government Workers	23	0.96	377	1.29	1,263	1.10
Self-Emp Workers	84	3.49	1,539	5.27	7,183	6.26
Unpaid Family Workers	5	0.21	67	0.23	271	0.24
007 Est. Civ Employed Pop 16+ by Occupation*	2,406		29,213		114,751	
Management, Business, and Financial Operations	115	4.78	1,838	6.29	12,573	10.96
Professional and Related Occupations	167	6.94	3,793	12.98	18,859	16.43
Service	545	22.65	6,720	23.00	21,025	18.32
Sales and Office	541	22.49	7,632	26.13	33,753	29.41
Farming, Fishing, and Forestry	162	6.73	460	1.57	811	0.71
Construction, Extraction and Maintainance	491	20.41	5,056	17.31	16,183	14.10
Production, Transportation and Material Moving	385	16.00	3,714	12.71	11,546	10.06
007 Est. Pop 16+ by Occupation Classification*	2,406		29,213		114,751	
Blue Collar	876	36.41	8,771	30.02	27,729	24.16
White Collar	823	34.21	13,241	45.33	65,044	56.68
Service and Farm	707	29.38	7,201	24.65	21,977	19.15
007 Est. Workers Age 16+, Transportation To Work*	2,359		28,435		112,380	
Drove Alone	1,366	57.91	20,213	71.08	88,358	78.62
Car Pooled	819	34.72	5,887	20.70	16,496	14.68
Public Transportation	13	0.55	463	1.63	1,044	0.93
Walked	8	0.34	560	1.97	1,602	1.43
Motorcycle	4	0.17	86	0.30	199	0.18
Bicycle	2	0.08	238	0.84	791	0.70
Other Means	74	3.14	371	1.30	877	0.78
Worked at Home	73	3.09	616	2.17	3,013	2.68
007 Est. Workers Age 16+ by Travel Time to Work*	2,286		27,818		109,367	
Less than 15 Minutes	436	19.07	6,458	23.22	29,522	26.99
15 - 29 Minutes	1,009	44.14	11,992	43.11	45,906	41.97
30 - 44 Minutes	449	19.64	5,575	20.04	20,576	18.81
45 - 59 Minutes	103	4.51	1,839	6.61	6,275	5.74
60 or more Minutes	289	12.64	1,954	7.02	7,087	6.48
007 Est. Average Travel Time to Work in Minutes*	31.50		27.59		26.35	



Prepared On: Wed May 16, 2007 Page Of 12




Radius:5571 ZIP DR, FORT MYERS, FL 33905-5015, aggregate Radius:5571 ZIP DR, FORT MYERS, FL 33905-5015, aggregate Radius:5571 ZIP DR, FORT MYERS, FL 33905-5015, aggregate

Est. Tenure of Occupied Housing Units Owner Occupied Renter Occupied Occ Housing Units, Avg Length of Residence Est. All Owner-Occupied Housing Values	0.00 - 1.00 m <i>Radius</i>	niles %	0.00 - 5.00 m Radius	iles	0.00 - 10.00 m Radius	niles %
Owner Occupied Renter Occupied Occ Housing Units, Avg Length of Residence	1,823	70	28,657	70	110,548	70
Occ Housing Units, Avg Length of Residence	1,129	61.93	16,826	58.72	78,346	70.87
	693	38.01	11,830	41.28	32,202	29.13
Est. All Owner-Occupied Housing Values	9		8		8	
	1,129		16,826		78,346	
Value Less than \$20,000	56	4.96	668	3.97	1,381	1.76
Value \$20,000 - \$39,999	60	5.31	777	4.62	1,468	1.87
Value \$40,000 - \$59,999	45	3.99	1,005	5.97	2,095	2.67
Value \$60,000 - \$79,999	101	8.95	1,372	8.15	3,157	4.03
Value \$80,000 - \$99,999	187	16.56	1,536	9.13	4,472	5.71
Value \$100,000 - \$149,999	388	34.37	4,218	25.07	13,972	17.83
Value \$150,000 - \$199,999	230	20.37	2,977	17.69	14,029	17.91
Value \$200,000 - \$299,999	34	3.01	2,274	13.51	17,702	22.59
Value \$300,000 - \$399,999	12	1.06	955	5.68	10,075	12.86
Value \$400,000 - \$499,999	8	0.71	431	2.56	4,213	5.38
Value \$500,000 - \$749,999	7	0.62	440	2.62	3,847	4.91
Value \$750,000 - \$999,999	2	0.18	98	0.58	1,127	1.44
Value \$1,000,000 or more	1	0.09	77	0.46	808	1.03
Est. Median All Owner-Occupied Housing Value	\$115,039		\$136,223		\$195,005	
Est. Housing Units by Units in Structure*	2,216		34,239		130,706	
1 Unit Attached	143	6.45	986	2.88	5,617	4.30
1 Unit Detached	1,162	52.44	14,398	42.05	67,194	51.41
2 Units	125	5.64	1,672	4.88	5,324	4.07
3 to 19 Units	152	6.86	5,361	15.66	19,500	14.92
20 to 49 Units	40	1.81	2,505	7.32	6,122	4.68
50 or More Units	8	0.26	1,625	4.75	5,076	3.88
Mobile Home or Trailer	7.50	0.36	1,023			
Boat, RV, Van, etc.	563	25.41	7,358	21.49	21,272	16.27



Prepared On: Wed May 16, 2007 Page 10 Of 12

Prepared By:



Prepared For:

Radius:5571 ZIP DR, FORT MYERS, FL 33905-5015, aggregate Radius:5571 ZIP DR, FORT MYERS, FL 33905-5015, aggregate Radius:5571 ZIP DR, FORT MYERS, FL 33905-5015, aggregate

Description	0.00 - 1.00 m <i>Radius</i>		0.00 - 5.00 m <i>Radius</i>	iles %	0.00 - 10.00 m <i>Radius</i>	niles %
2007 Est. Housing Units by Year Structure Built	2,216		34,239		130,706	
Housing Units Built 1999 to 2007	201	9.07	6,022	17.59	33,433	25.58
Housing Unit Built 1995 to 1998	56	2.53	1,229	3.59	7,642	5.85
Housing Unit Built 1990 to 1994	122	5.51	2,140	6.25	10,347	7.92
Housing Unit Built 1980 to 1989	525	23.69	6,828	19.94	32,790	25.09
Housing Unit Built 1970 to 1979	670	30.23	7,903	23.08	25,158	19.25
Housing Unit Built 1960 to 1969	406	18.32	5,457	15.94	12,724	9.73
Housing Unit Built 1950 to 1959	156	7.04	2,645	7.73	5,412	4.14
Housing Unit Built 1940 to 1949	45	2.03	941	2.75	1,569	1.20
Housing Unit Built 1939 or Earlier	34	1.53	1,074	3.14	1,631	1.25
2007 Est. Median Year Structure Built **	1977		1979		1986	

^{*}In contrast to Claritas Demographic Estimates, "smoothed" data items are Census 2000 tables made consistent with current year estimated and 5 year projected base counts.





Claritas Tech Support: 1 800 866 6511

^{**1939} will appear when at least half of the Housing Units in this reports area were built in 1939 or earlier.

Appendix: Area Listing

Area Name:

Type: Radius Reporting Detail: Aggregate Reporting Level: Block Group

Radius Definition:

5571 ZIP DR Latitude/Longitude 26.663523 -81.806745

FORT MYERS, FL 33905-5015 Radius 0.00 - 1.00

Area Name:

Type: Radius Reporting Detail: Aggregate Reporting Level: Block Group

Radius Definition:

5571 ZIP DR Latitude/Longitude 26.663523 -81.806745

FORT MYERS, FL 33905-5015 Radius 0.00 - 5.00

Area Name:

Type: Radius Reporting Detail: Aggregate Reporting Level: Block Group

Radius Definition:

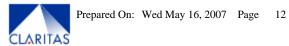
5571 ZIP DR Latitude/Longitude 26.663523 -81.806745

FORT MYERS, FL 33905-5015 Radius 0.00 - 10.00

Project Information:

Site: 1

Order Number: 965238026



Claritas Tech Support: 1 800 866 6511

© 2007 CLARITAS INC. All rights reserved.

Prepared By:

Of 12



Prepared For: