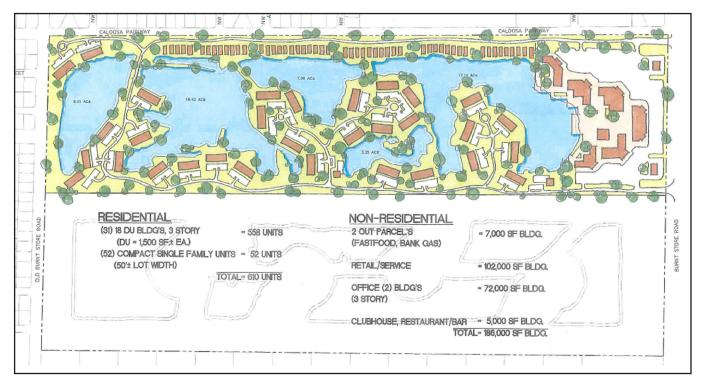


159± Ac. Mixed Use Development Site FOR SALE



LOCATION: 3620-3630 Burnt Store Rd N., Cape Coral, FL 33993

STRAP #: 19-43-23-C2-00001.0020; .0000; .0010

LAND USE: Mixed Use

SIZE: $159.46 \pm \text{Acres}$

UTILITIES: Accessible

PRICE: \$4,900,000

COMMENTS: This mixed-use development property allows up to 693 residential units and 740,520

sq. ft. of commercial with multiple allowable uses and frontage on Burnt Store Road. Located in northwest Cape Coral, 3± miles south of the Charlotte County line. The

lakes consist of over 800,000± cubic yards of fill dirt.

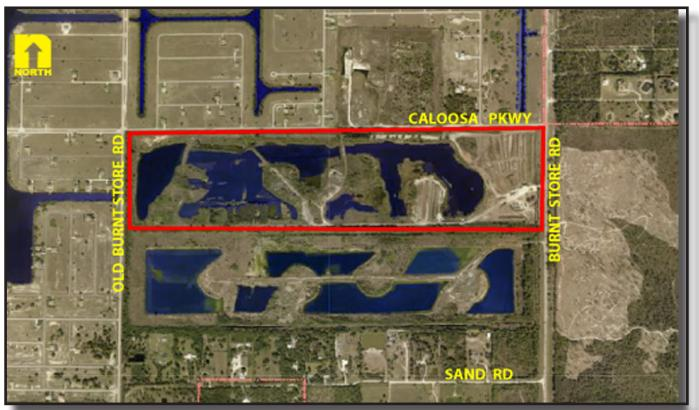
CONTACT: TOM WOODYARD

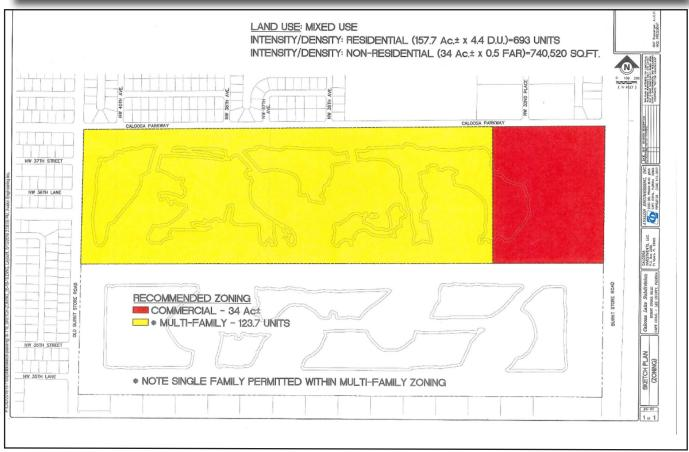
PHONE: (239) 425-6011

E-MAIL: twoodyard@wa-cr.com

The statements and figures presented herein, while not guaranteed, are secured from sources we believe authoritative. Subject to prior sale, lease, withdrawal and price change without notice.

3620-30 Burnt Store Rd N, Cape Coral, FL 33993











The statements and figures presented herein, while not guaranteed, are secured from sources we believe authoritative. Subject to prior sale, lease, withdrawal and price change without notice.